


Baseline Documentation for Protected Lands

Carol Lynn Trocki,

Conservation Biologist

&
Scott Ruhren, Director of
Conservation ASRI

March 15, 2008




Workshop Topics

What should be included in a Baseline Documentation Report (BDR)?


Where can you find the information?

What resources are available?



LTA Standards & Practices Standard 8: Evaluating and Selecting Conservation Projects

Practice F.
Documenting Conservation Values
The land trust documents the condition of the important conservation values and public benefit of each property, in a manner appropriate to the individual property and the method of protection.



LTA Standards & Practices Standard 11: Conservation Easement Stewardship

Practice B.
Baseline Documentation Report
For every easement, the land trust has a baseline documentation report (that includes a baseline map) prepared prior to closing and signed by the landowner at closing...



LTA Standards & Practices Standard 11: Conservation Easement Stewardship

Practice B. Baseline Documentation Report cont.

...The report documents the important conservation values protected by the easement and the relevant conditions of the property as necessary to monitor and enforce the easement...



Baseline Documentation Reports (BDRs)

- •Records the condition of the property at the time of easement acquisition
- Provides evidence of conservation values (public benefit)
- Provides a reference for future monitoring



Baseline Documentation Reports (BDRs)

- •Ideally completed prior to the signing of a Conservation Easement (or fee transaction)
- Generally prepared by the Grantee (Conservation Easement holder)
- Required by the IRS for taxdeductible donations

Baseline Documentation Case Studies

Audubon Society of Rhode Island

Case 1: Ecological Restoration


BDR used to choose a target or reference

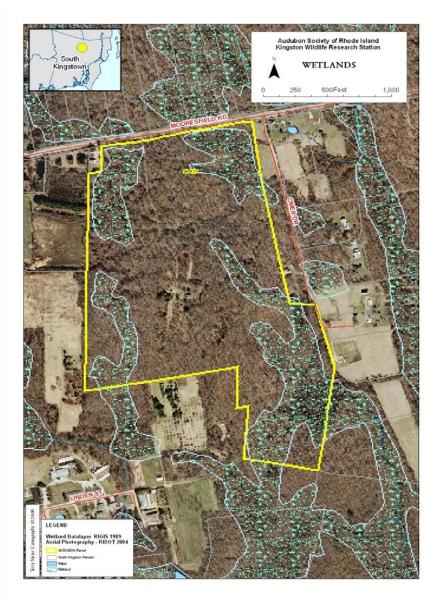
Kingston Wildlife Research Station



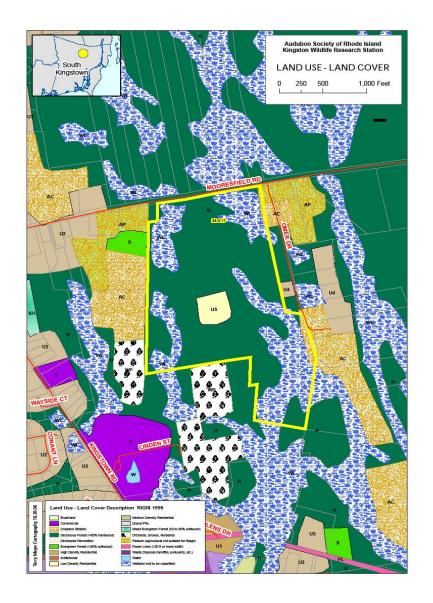
- Owned by ASRI yet still applicable
- Joint relationship with URI
- Long history of monitoring
- Borders easy to find

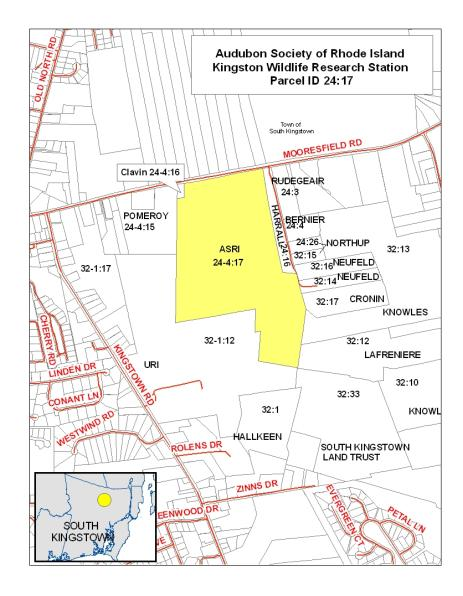
KWRS from 1939-2004





Compiling maps






Restoration Rationale



Restoring KWRS December 2006 – July 2007





Restoring KWRS December 2006 – July 2007



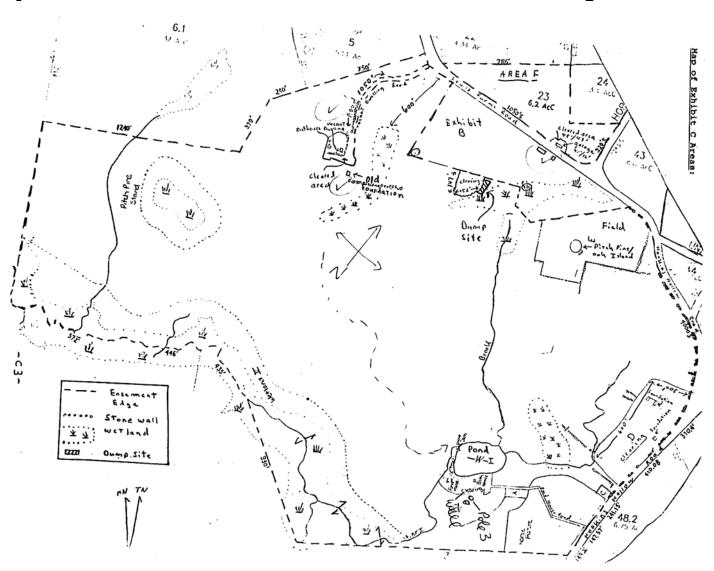




Case 2: Ten Years After

When a BDR helps with a long-overdue visit

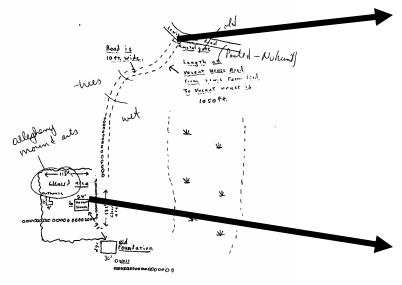
Baldwin Easement, 1995 Approx. 200 acres of mostly forest



Baldwin Easement, 1995 to 2008

EXHIBIT D

Vacant House: There is a vacant house in the northwestern region of the estate. There is a ten foot wide dirt road that leads to this house from an iron gate on Lewis Farm Road. The house is boarded up and is adjacent to an old shack/outhous. House discussions are 24 by 18. The old shack discussions are 9 by 11 in an L-when. House discussions are approximately 830' south of Lewis Farm Road along the dirt path are house; an old stone foundation and well 91' south of the vacant house.







Baldwin Easement, 1995 to 2008

- "Existing Conditions" still existing
- Landmarks still detectable
- Ecological descriptions still appropriate
- Horse pasture no longer with horses





Without a BDR?



- Statement of Acknowledgement (with signature page)
- Table of Contents
- Purpose Statement

- •File name, current landowner
- Location (plat/lot, street address, road map)
- Acreage information



Location Map



- Prior land uses (historic aerial photography, local history, etc.)
- Current land uses
- •Future land uses (including summary of restrictions within CE)

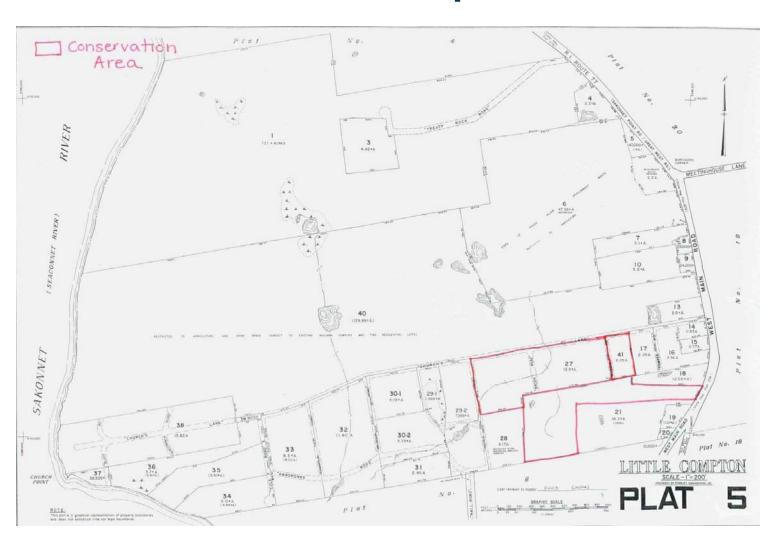


Summary of Conservation Values

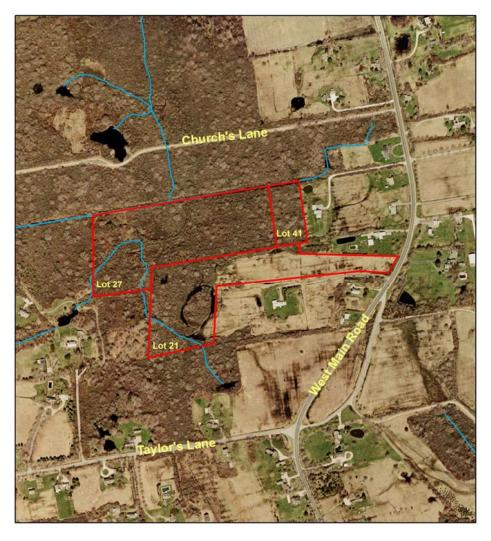
Site Description:

- Landscape setting (surrounding landuse, nearby conserved lands)
- Topography
- Soil characteristics

Tax Assessor's Plat Map



Aerial Photo / Property Map







0	135	270	540	810	1,080
					Fee

Created by: Carol Lynn Trocki, 12/2007 For the Sakonnet Preservation Association Datalayers: 2003-2004 RIDOT 1:5,000 scale digital true color orthophotographs, stream datalayer (from RIGIS).

Landscape **Context** Map







Datalayers: 2003-2004 RIDOT 1:5,000 scale digital true color orthophotograph; Conserved Lands Datalayer, RIDEM, 4/2007 (from RIGIS).

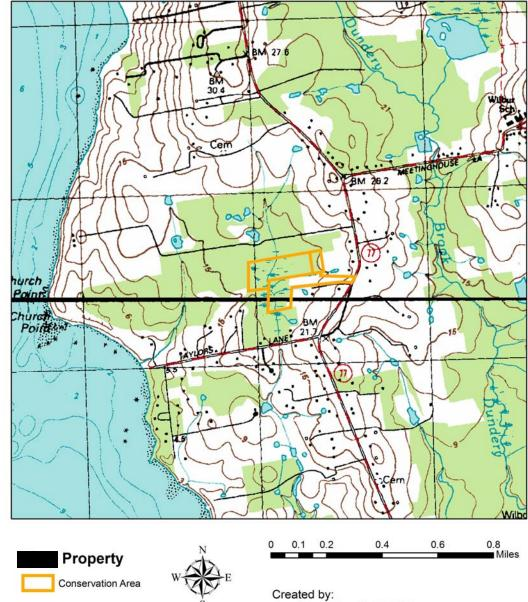
0.1 0.2

Topographic Map

elevational change

topographical features

Source: USGS topographical quads



Created by:
Carol Lynn Trocki, 12/2007
For the Sakonnet Preservation Association
Datalayers: USGS 7.5 Minute Topological
Quadrangle, Tiverton and Sakonnet Point
Quads (from RIGIS).

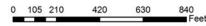
Soils Map

- soil types
 - •slope
- acreage
- drainage
 - •uses


Source: RI Soil Survey, NRCS Soil Maps







Created by:
Carol Lynn Trocki, 12/2007
For the Sakonnet Preservation Association
Datalayers: 2003-2004 RIDOT 1:5,000
scale digital true color orthophotographs,
RISSURGO datalayer, USDA-NRCS, 1996
(from RIGIS).



Conservation Values


- Agricultural Resources
- Water Resources
- Wildlife Habitat / Conservation
 Resources
- Scenic, Recreation, and Other Resources



Agricultural Resources

- •Does the property contain Prime Farmland Soils or Soils of Statewide Importance?
- •Does the property have a current or past agricultural use?
- •Is the property suitable for agriculture and located near other agricultural properties?


List agricultural uses, crops, etc.



Water Resources

- Does the property contain a river, stream, or other water body?
- •Does the property fall within a public drinking watershed or other sensitive area?
- •Does the property contain wetlands?

Describe drainage basin, distance from nearest water body, types of water courses (source and drainage information), wetland types.



Wildlife Habitat / Conservation Resources

- •Does the property contain any rare or endangered species, or species of particular management concern? (might it during another part of the year?)
- Does the property contain any rare or unusual habitats?

Provide representative list of plants and animals observed using the property, list of natural (or agricultural) community types, assessment of habitat connectivity, etc.

The following fauna and flora were observed on the Premises during a site visit on December 13, 2007:

FAUNA

Birds

Blue Jay (*Cyanocitta cristata*)
Black-capped Chickadee (*Poecile atricapilla*)
Song Sparrow (*Melosoiza melodia*)
White-throated Sparrow (*Zenotrichia albicollis*)
Northern Cardinal (*Cardinalis cardinalis*) – nest observed



Mammals

White-tailed Deer (*Odocoileus virginianus*) – by track Coyote (*Canis latrans*) – by track

FLORA

(Species recognized by the Rhode Island Invasive Species Council are shown in bold.)

American Holly (*Ilex opaca*)

Asian Bittersweet (*Celastrus orbiculatus*) Aster (*Aster* spp.)

Autumn Olive (Elaeagnus umbellata)

Bluejoint Grass (Calamagrostris canadensis)

Buttonbush (Cephalanthus occidentalis)

Cat-tail (Typha latifolia)

Common Privet (Ligustrum vulgare)

Common Reed (*Phragmites australis*)

Dock (Rumex spp.)

Fox-Grape (Vitis labrusca)

Goldenrod (Solidago spp.)

Greenbrier (Smilax rotundifoia)

Highbush Blueberry (Vaccinium corymboum)

Ironwood (Capinus caroliniana)

Japanese Honeysuckle (Lonicera japonica)

Joe-Pye Weed (Eupatorium dubium)

continued....





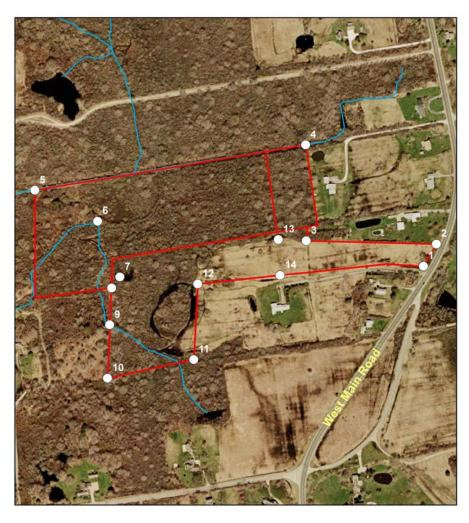
Scenic, Recreation, & Other Resources

- •Does the property fall within a scenic area? Are there scenic benefits available to the public (ie. public road or water frontage)?
- Does the property provide public recreation opportunities?
- •Does the property contain stone walls, or other cultural or historic resources?
- •Are there other valuable attributes not mentioned elsewhere?



- Documentation of all existing human made features
- Copy of municipal plat map showing the property
- Copy of engineering survey
- Photo documentation (description and photos)

Photo Documentation Map









Created by: Carol Lynn Trocki, 12/2007 For the Sakonnet Preservation Association Datalayers: 2003-2004 RIDOT 1:5,000 scale digital true color orthophotographs, stream datalayer (from RIGIS).

Photo Documentation



Photo 1A

Looking WSW along the southern boundary of the Conservation Area, alongside the driveway from the entrance near West Main Road.

Photographed by Carol Lynn Trocki 12/13/07

BDR Best Practices

- •Create at least 3 original hard copies: 1 for landowner, 1 for files, 1 for archive (can also be publicly recorded with CE)
- •Use digital storage for reference, stewardship, monitoring, etc.
- Use archival quality materials (film, ink, binding materials)
- Include statement of qualifications for BDR creator

