### National Wild & Scenic Rivers

"It is hereby declared to be the policy of the United States that certain selected rivers of the Nation which, with their immediate environments, possess outstandingly remarkable scenic, recreational, geologic, fish and wildlife, historic, cultural or other similar values, shall be preserved in free-flowing condition, and that they and their immediate environments shall be protected for the benefit and enjoyment of present and future generations."

(Wild & Scenic Rivers Act, October 2, 1968)

### Wild & Scenic Rivers Act

#### The Act:

#### 1. Protects against dams

The Congress declares that the established national policy of dams and other construction at appropriate sections of the rivers of the United States needs to be complemented by a policy that would preserve other selected rivers ... in their free-flowing condition to protect the water quality of such rivers and to fulfill other vital national conservation purposes.

#### 2. Provides for appropriate use and development

The Act is notable for safeguarding the special character of these rivers, while also recognizing the potential for their appropriate use and development. It encourages river management that crosses political boundaries and promotes public participation in developing goals for river protection.

### Nationwide Rivers Inventory

More than 3,400 free-flowing river segments that are believed to possess one or more "outstandingly remarkable" natural or cultural values judged to be of more than local or regional significance.

A river segment may be listed on the NRI if it is freeflowing and has one or more "outstandingly remarkable values" (ORVs). Chipuxet River, Worden Pond to Kingston Road (Segment includes Great Swamp, which is the largest swamp in New England and supports extensive swamp forest and marsh vegetation. The area is a National Natural Landmark.)

Pawcatuck River, Bradford to Worden Pond (The topography, including outwash plains and depressions forming Kettle Hole Lake, is an exceptional example of glacial deposition of the late Ice Age.)

Pawcatuck River, Nooseneck Hill Road to Bradford (Segment includes portions of the site where a decisive colonial battle was fought with the Narragansett Indians.)

Wood River, KG Ranch Road to headwaters (Segment is in close proximity to the urban population centers of southeastern New England and includes significant and diverse recreation features including a trout fishery, a trail network, and Class II canoe waters.)

Wood River, Alton Pond to I-95 (Segment is unique in that it contains a significant trout fishery and wildlife habitat in close proximity to major urban population centers of southeastern New England.)

### Two Ways to Designate a River

Act of Congress – requires an act for a "study" and then an act for designation.

Locally initiated designation – A state designated river nominated by Governor and signed by Secretary of the Interior. These rivers are administered by the State (with local assistance).

### Partnership Wild & Scenic Rivers

Helps communities preserve and manage their own river-related resources locally by bringing together State, county, and community managers to preserve the outstanding and remarkable values for which the rivers were set aside.

Eightmile – CT Farmington – CT Sudbury, Assabet, Concord – MA Taunton – MA Westfield - MA Lamprey - NH





As of 2008 (40th anniversary of the Act) More than 11,400 miles of 168 rivers in 38 states and Puerto Rico; (a little more than one-quarter of one percent of the nation's rivers).

Omnibus Lands Package – 2009 Adds 86 more rivers in 8 states.

By comparison, more than 75,000 large dams across the country have modified at least 600,000 miles, or about 17%, of American rivers.

### **Outstandingly Remarkable**

> Scenery > Recreation > Geology ➢ Fish > Wildlife > Prehistory > History > Cultural





### **Three Categories**

Wild — Free of impoundments and generally inaccessible except by trail, with watersheds or shorelines essentially primitive and waters unpolluted.

Scenic — Free of impoundments, with shorelines or watersheds still largely primitive and shorelines largely undeveloped, but accessible in places by roads.

Recreational — Readily accessible by road or railroad, that may have some development along their shorelines, and that may have undergone some impoundment or diversion in the past.

### Wild & Scenic Designation

#### Effects of Wild & Scenic designation:

 Create coalition of agencies, non-profits, towns & National Park Service to implement the locally developed management plan

 Provide access to federal funding for implementing the plan and supporting the coalition

Prohibits new dams or hydroelectric development

 Makes preservation of outstanding resources a paramount factor for all river-related projects that require federal permits.

### Wild & Scenic Designation

Effects of Wild & Scenic designation: What Designation WON'T Do:

> Designation will not stop development. Designation itself would only effect federally licensed or assisted water resource projects that would impact the river's outstanding values.

> Designation will not rezone private land or change property rights. Land use controls on private land are solely a matter of state and local jurisdiction.

> •Designation does not require landowners to provide access to their land.

### **Buckeye Brook**

Fisheries
Wildlife
Archaeology/History
Scenery
Recreation





# History

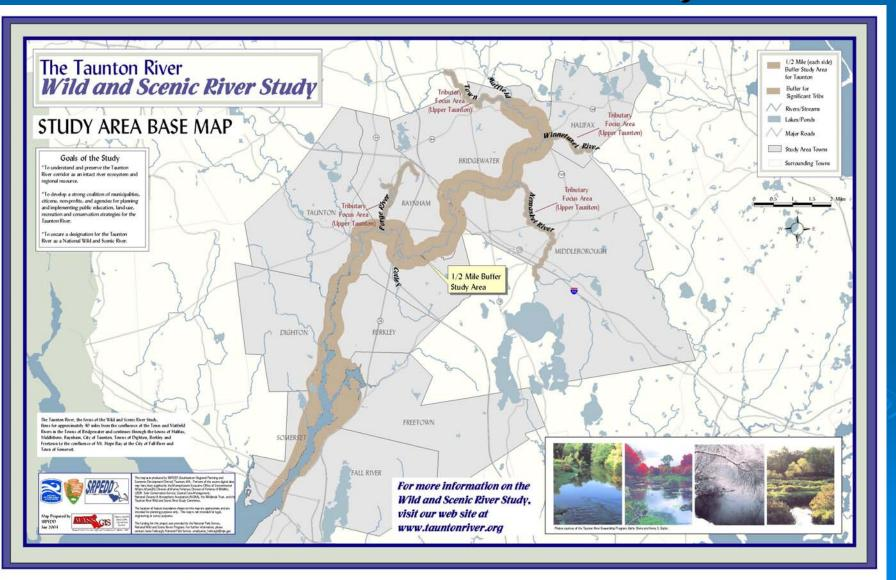




# Scenery and Recreation



## **Taunton River Study**



### History of Taunton River Wild & Scenic

Local beginnings

Congressional Authorization of Study (2000)

Study Committee created

- Towns each appoint representatives
- State representatives
- Nonprofit representatives (MA & RI)
- National Park Service
- SRPEDD

### Wild & Scenic River study

•What's special about the Taunton River? (Identify "outstandingly remarkable values" and gather background info.)

• How will we protect "what's special" about the river for future generations? (*Create Stewardship Plan/Stewardship Council*)

Create maps and web site to study and present data

Meet with and get input from towns and public

Survey the tributaries and gather additional information

## **Taunton River**

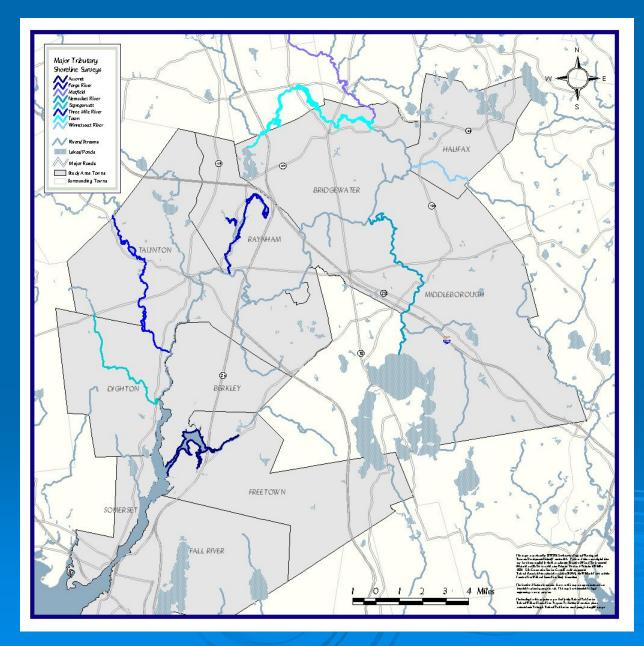
- > Agriculture
- Archaeology and History
- Ecology and Biological Diversity
- > Fisheries
- Recreation and Scenery
- > Narragansett/Mount Hope Bay Estuary



### Goals of Study & Committee

- To understand, preserve and restore the Taunton River corridor as an intact river ecosystem and regional resource
- To develop a strong coalition of municipalities, citizens, non-profits, and agencies for planning and implementing public education, land-use, recreation and conservation strategies for the Taunton River
- To secure designation of the Taunton River as a National Wild and Scenic River

### **Tributaries**






































### **Stream Team Implementation Projects**

Johnson's Pond Kiosk – Eagle Scout Project
Nemasket River Brochure
Friends of Dighton Rock State Park

Educational Programs
Creative Theater

Real Estate Appraisal Fees – Wildlands Trust
Satucket River Macroinvertebrate Survey

#### www.tauntonriver.org

